

A cloudfree Europe with Sentinel-2

Joachim Ungar EOX @ungarjo



An (almost) cloudfree Europe Earth with Sentinel-2

Joachim Ungar EOX @ungarjo



Sentinel-2 basics

- 10 meter resolution
- 13 bands
- Sentinel-2A launched June 2015
- Sentinel-2B launched March 2017
- Full constellation:
 - 10 days revisiting time per satellite on equator
 - At least 5 days revisiting time on full constellation
 - Higher latitudes almost daily
- MGRS tiles (UTM projections)



Cloudless mosaic


- Summer / high vegetation
- No clouds & cloud shadows
- seamless





Pixel selection

- Use cloud masks of ESA
- Build pixel stacks
- Sort pixels by brightness
- Third quartile (bright → dark)
- Take average to smooth out
- Alternatives tested: jenks & biggest gap clusters
- +/-
 - reasonably fast
 - prone to cloudmask errors





Atmospheric "correction"





- Only Level-1C data available
- Processing Level-2A too costly
- Quickfix: stretching band values
- https://www.planet.com/pulse/color-correction/



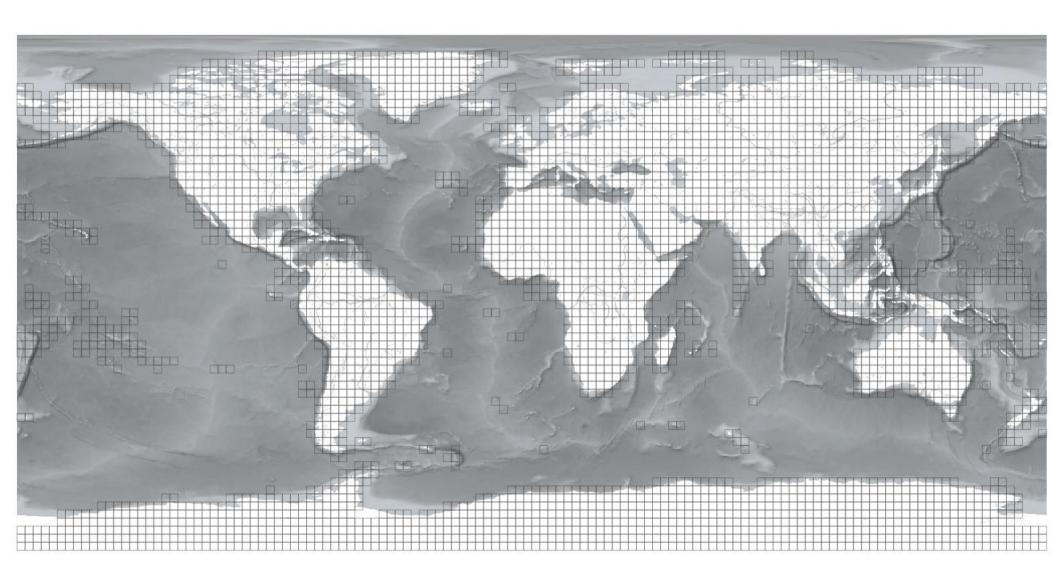
Process



- Fully automated (no manual scene preselection)
- EC2 instances
- S3 bucket to store results
- Celery task queuing

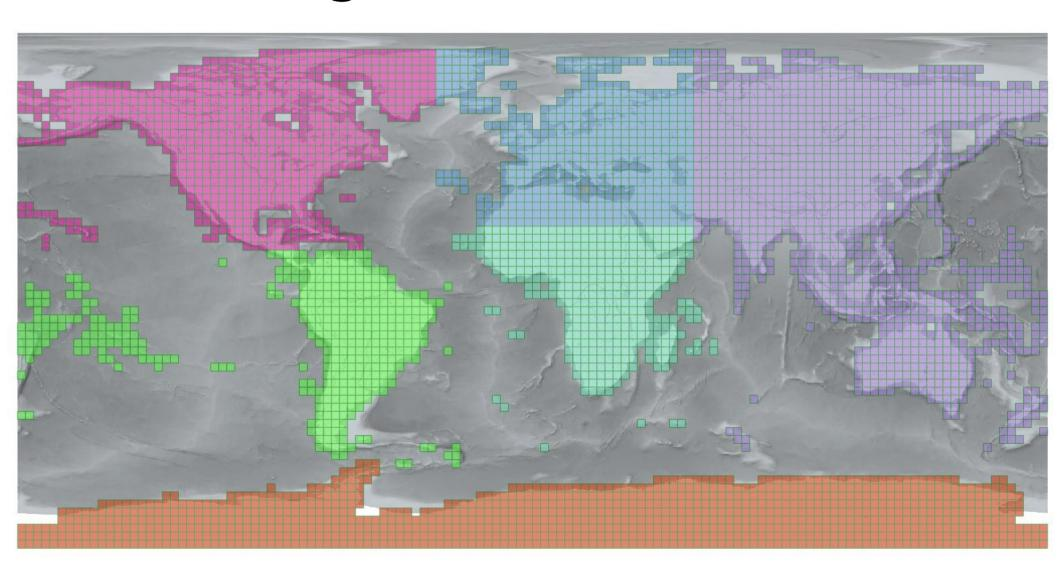


Process zones





Process regions





Process worker

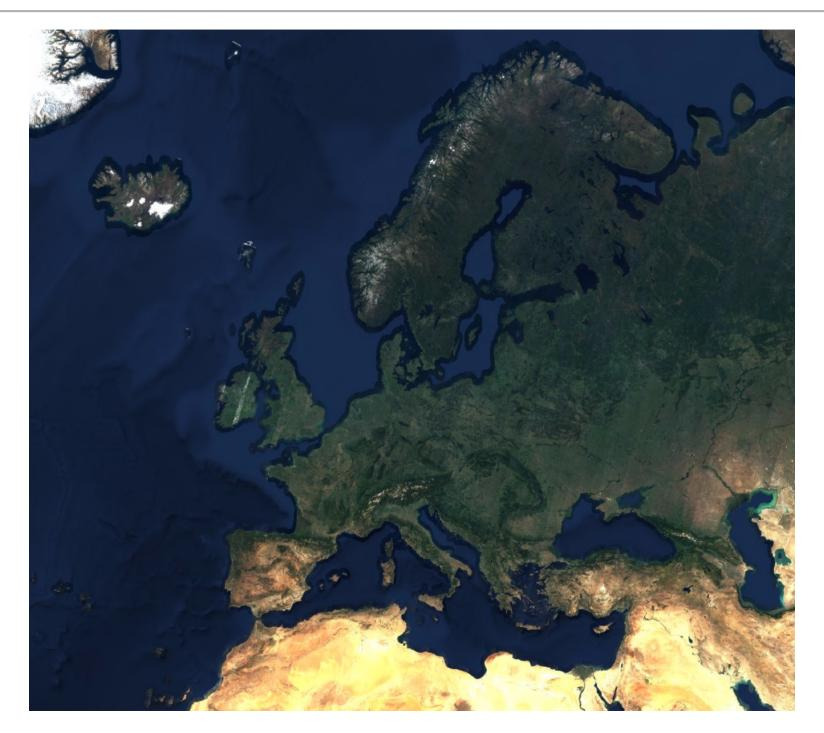
- Get zone ID from queue
- Get data for each zone
- Read & reproject data as NumPy arrays (mapchete/Python)
- Extract pixels (organite/Cython)
- Upload result to bucket




Europe test run

- Processed in February 2017
- ~2 weeks on ~20 EC2 instances
- data
 - May 2016 until September 2016
 - Only Sentinel-2A
- Release at Sentinel-2B launch event in March
- https://s2maps.eu/

















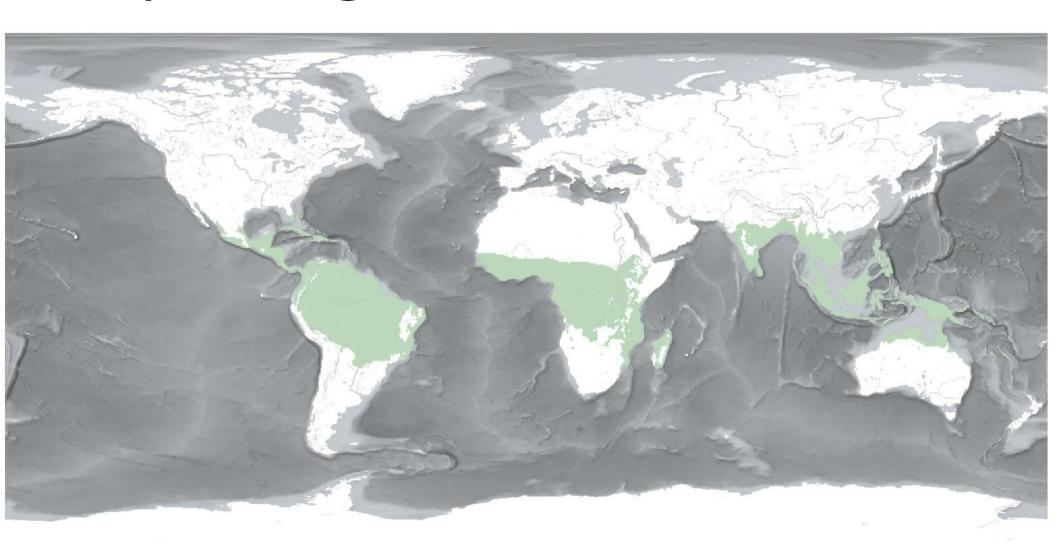




Next: the world

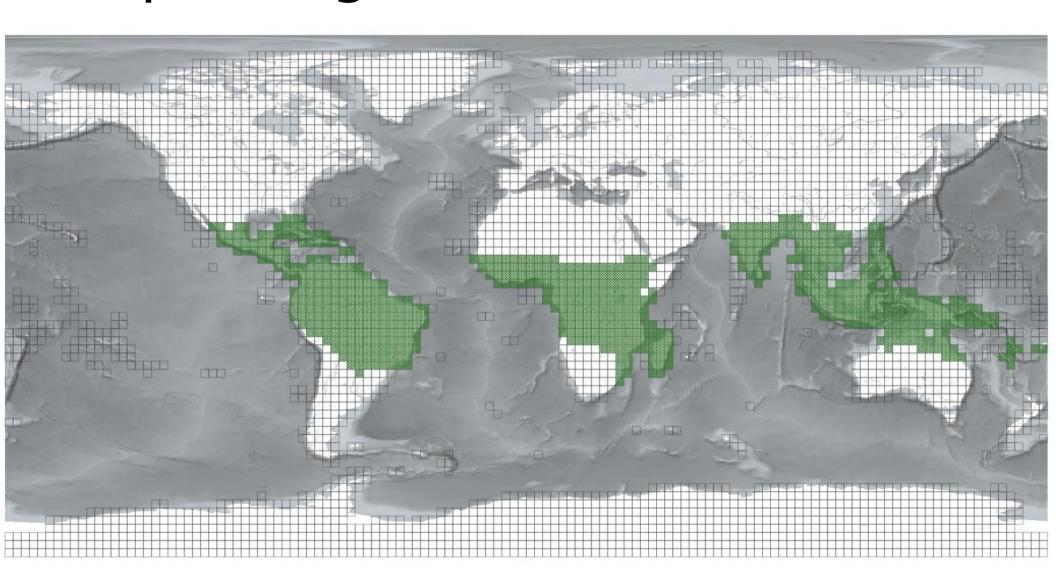


Tropical regions





Tropical regions





Process

- Time spans:
 - Northern hemisphere:
 - May 2016 until September 2016
 - Southern hemisphere:
 - November 2016 until March 2017
 - Tropical regions:
 - May 2016 until April 2017
- Software Updates:
 - Read all of the data at once for processing (mapchete)
 - Updated Cython code (orgonite): 2-3x speed




Results

- Ran for ~4 weeks
- ~20 EC2 instances
- Generated GeoTIFFS available at AWS
 - Bucket ID: eox-s2maps
 - Region: eu-central-1



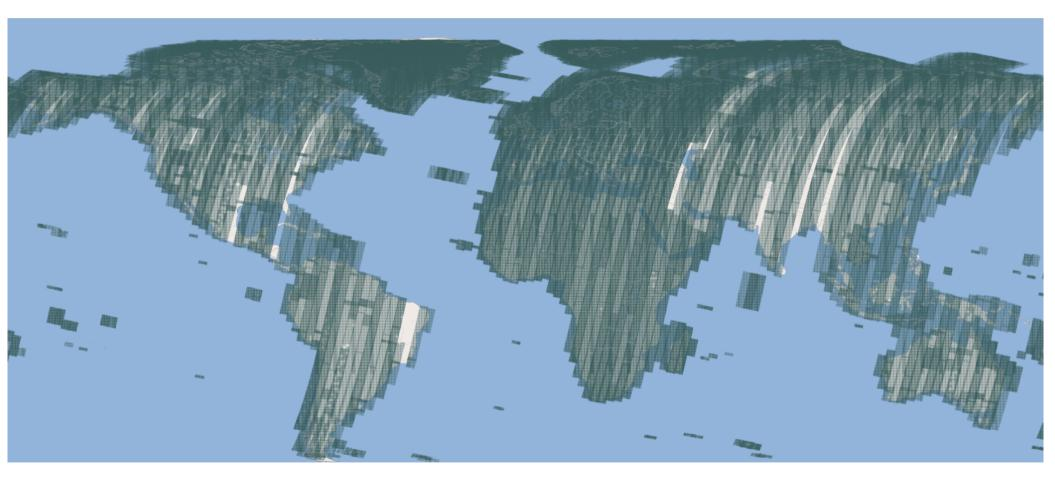










Current Sentinel-2 coverage



https://code-de.org, June 2017









Outlook

- Release global map (soon!)
- Use Level-2A data
- Improve pixel selection
- Build custom mosaics
 - user defined time range
 - user defined spectral bands



Thanks!

- https://s2maps.eu
- https://maps.eox.at
- http://github.com/ungarj/mapchete

office@eox.at

joachim.ungar@eox.at

Twitter: @ungarjo